

August 15, 2024

Via Electronic

Ms. Alaina Osimowicz Mining and Minerals Division 1220 South St. Francis Dr. Santa Fe, NM 87505-6110

Dear Ms. Osimowicz:

Re: Permit GR093ER – Part 4 Exploration Permit; Proof of Public Notice for Permit Application for the Tyrone Peak Project

Freeport-McMoRan Tyrone Inc. (Tyrone) submitted a permit application request for the Tyrone Peak exploration project in a letter dated January 22, 2024. Enclosed are documents proving the public has been notified of this application.

Pursuant to 19.10.9.903 A. through H. NMAC, the public notices for the Tyrone Peak Project have been mailed to local landowners (within ½ mile of the property boundaries), interested parties, published in the local newspaper, and posted at 4 public locations on July 25, 2024 (see attachments).

Thank you for taking the time to review the proof of public notices. If you have any questions, please contact Ms. Raechel Roberts at (575) 956-3290.

Sincerely,

Sherry Burt-Kested
Sherry Burt-Kested

Environmental Services Manager

SBK:rmr Attachments 20240815-100

c: Clint Chisler – MMD

Legal Notice

Pursuant to the New Mexico Mining Act Rules, 19.10.4 and 19.10.9.903A. through H. NMAC, Freeport-McMoRan Tyrone Inc. (Tyrone) applied to the Mining and Minerals Division, New Mexico Energy, Minerals and Natural Resources Department (MMD) for an exploration permit adjacent to and northeast of the existing mining operation permitted under Tyrone Mine Permit GR010RE. Tyrone proposes to conduct exploration activities including construction of drill pads, access roads, and drilling to explore for copper minerals within a exploration permit area (referred to as Tyrone Peak) of approximately 900 acres. The actual disturbance associated with exploration is estimated to be approximately 40 acres for the current phase of exploration. Financial assurance to reclaim new disturbances related to exploration activities only is proposed.

<u>Location of real property affected</u>: The Tyrone Peak Exploration Project is located on private property adjacent to and northeast of the Tyrone Mine (approximately 10 miles south and 1 mile west of Silver City, Grant County, NM). The Tyrone Peak Exploration Project area is located within Sections 7, 17, and 18 of Township 19 South, Range 14 West and Sections 12-13 of Township 19 South, Range 15 West of the USGS 7.5' Tyrone, NM quadrangle map.

<u>Permittee and mailing address</u>: Freeport-McMoRan Tyrone Inc., Environmental Services Department, P.O. Box 571, Tyrone, New Mexico 88065.

A copy of the updated application is available for viewing during normal business hours at:

New Mexico Energy, Minerals and Natural Resources Department Mining and Minerals Division 1220 South St. Francis Drive Santa Fe, New Mexico 87505

And also at:
Freeport McMoRan Tyrone Inc.
Environment Services Department
Tyrone Mine Road, Highway 90
Tyrone, New Mexico 88065

This application can also be viewed or downloaded from the New Mexico Energy, Minerals and Natural Resources Department website at:

GR093ER Tyrone Peak Exploration Project - Regular Exploration Project (Part 4) - Mining and Minerals (nm.gov)

Name and address to submit written comments or requests for Public Hearing:

Written comments and/or requests for a public hearing with regard to the exploration permit application shall be submitted to: Albert Chang, Director, Mining and Minerals Division, 1220 South St. Francis Drive, Santa Fe, New Mexico 87505 or by email at: emnrd.mmd2@state.nm.us. Within 30 days of the date of this public notice, any interested person may file written comments regarding the application with the Director at the above address and may request a public hearing.

Aviso Legal

En conformidad con las Reglas de la Ley de Minería de Nuevo México, 19.10.4 y 19.10.9.903A. a través de H. NMAC, la Compañía Freeport-McMoRan Tyrone Inc (Tyrone) solicitó a la División de Minería y Minerales, Departamento de Energía, Minerales y Recursos Naturales de Nuevo México (MMD, por sus siglas en inglés) un permiso de exploración adyacente y al noreste de la operación minera existente permitida bajo el Permiso de Mina de Tyrone GR010RE. Tyrone propone realizar actividades de exploración que incluyan la construcción de plataformas de perforación, caminos de acceso y perforación para explorar minerales de cobre dentro de un área de permiso de exploración (referida como Tyrone Peak) de aproximadamente 900 acres. Se estima que la perturbación real asociada con la exploración es de aproximadamente 40 acres para la fase actual de exploración. Se propone garantía financiera para recuperar nuevas perturbaciones relacionadas únicamente con actividades de exploración.

<u>Ubicación del inmueble afectado</u>: El Proyecto de Exploración Tyrone Peak está ubicado en una propiedad privada adyacente y al noreste de la Mina Tyrone (aproximadamente 10 millas al sur y 1 milla al oeste de Silver City, Condado de Grant, Nuevo México). El área del Proyecto de Exploración de Tyrone Peak está ubicada dentro de las Secciones 7, 17 y 18 del Municipio 19 Sur, Rango 14 Oeste y las Secciones 12-13 del Municipio 19 Sur, Rango 15 Oeste del mapa cuadrangular de Tyrone, NM de 7.5' del USGS.

<u>Titular del permiso y dirección postal</u>: Compañía Freeport-McMoRan Tyrone Inc., Departamento de Servicios Ambientales, P.O. Box 571, Tyrone, Nuevo México 88065.

Una copia de la solicitud actualizada está disponible para su visualización durante horas hábiles en:

Departamento de Energía, Minerales y Recursos Naturales de Nuevo México División de Minería y Minerales 1220 South St. Francis Drive Santa Fe, Nuevo México 87505

> Y también en: Compañía Freeport-McMoRan Tyrone Inc. Departamento de Servicios Ambientales Tyrone Mine Road, Highway 90 Tyrone, Nuevo México 88065

Esta solicitud también se puede ver o descargar del sitio web del Departamento de Energía, Minerales y Recursos Naturales de Nuevo México en:

GR093ER Tyrone Peak Exploration Project - Regular Exploration Project (Part 4) - Mining and Minerals (nm.gov)

Nombre y dirección para enviar comentarios, objeciones o solicitudes de Audiencia Pública por escrito:

Los comentarios escritos y/o solicitudes de audiencia pública con respecto a la solicitud de permiso de exploración deberán enviarse a: Albert Chang, director, División de Minería y Minerales, 1220 South St. Francis Drive, Santa Fe, New México 87505 o por correo electrónico a: emnrd.mmd2@state.nm.us. Dentro de los 30 días siguientes a la fecha de este aviso público, cualquier persona interesada podrá presentar comentarios por escrito sobre la solicitud ante el director en la dirección anterior y podrá solicitar una audiencia pública.

Legal

STATE OF NEW MEXICO SIXTH JUDICIAL DISTRICT COURT GRANT COUNTY

Cause No. D-608-PB-2024-00016 Judge Tom F. Stewart

IN THE MATTER OF SAMUEL SWIFT

Legal

By Pass Self Storage 4028 Hwy 90 South Silver City, NM 88061

By Pass Self Storage does hereby give notice of a public sale on August 10, 2024 at 9:00 a.m. and ending at 10:00 a.m. at By Pass Self Storage, 4028 Hwy 90 South, Silver City, NM to sell personal property to sat-isfy liens belonging to:

Christina Smith 2809 Hwy 90 S. Silver City, NM 88061 Household

HOLDSWORTH, a/k/a

a/k/a SAMUEL

SAMUEL S. HOLDSWORTH,

HOLDSWORTH, DECEASED.

NOTICE TO CREDITORS

EN that the undersigned has

been appointed personal rep-

resentative of the estate of the

NOTICE IS HEREBY GIV-

Jv25,Aq1

Legal

Aviso Legal En conformidad con las Reglas de la Ley de Minería de Nuevo de la Ley de Mineria de nuevo México, 19.10.4 y 19.10.9.903A. a través de H. NMAC, la Com-pañía Freeport-McMoRan Ty-rone Inc (Tyrone) solicitó a la División de Minería y Minerales, Departamento de Energia, Minerales y Recursos Naturales de Nuevo México (MMD, por sus siglas en inglés) un permiso de exploración adyacente y al noreste de la operación minera existente permitida baio el Permiso de Mina de Tyrone GR010RE. Tyrone pro-pone realizar actividades de exploración que incluyan la construcción de plataformas de perforación, caminos de acceso v perforación para explorar mierales de cobre dentro de un área de permiso de exploración (referida como Tyrone Peak) de aproximadamente 900 acres. Se estima que la perturbación real asociada con la exploración es de aproximadamente 40 acres para la fase actual de exploración. Se propone garantía financiera para recuperar nue-vas perturbaciones relacionadas únicamente con actividades de exploración

Ubicación del inmueble afectado: El Provecto de Exploración Tyrone Peak está ubicado en una propiedad privada adyacente y al noreste de la Mina Tyrone (aproximadamente 10 millas al sur y 1 milla al oeste de Silver City, Condado de Grant, Nuevo México). El área del Proyecto de Exploración de Tyrone Peak está ubicada dentro de las Sec esta ubicada dentro de las Sec-ciones 7, 17 y 18 del Municipio 19 Sur, Rango 14 Oeste y las Secciones 12-13 del Municip-io 19 Sur, Rango 15 Oeste del mapa cuadrangular de Tyrone, NM de 7.5' del USGS.

Titular del permiso y dirección postal: Compañía Freeport-Mc-MoRan Tyrone Inc., Departa-mento de Servicios Ambiental-

es, P.O. Box 571, Tyrone, Nue-

vo México 88065.
Una copia de la solicitud actualizada está disponible para visualización durante horas

Departamento de Energía, Minerales y Recursos Naturales de Nuevo México División de Minería y Minerales 1220 South St. Francis Drive Santa Fe, Nuevo México 87505

Y también en: Compañía Freeport-McMoRan Tyrone Inc. Departamento de Servicios Ambientales yrone Mine Road, Highway 90 Tyrone, Nuevo México 88065

Esta solicitud también se puede ver o descargar del sitio web del Departamento de Energía, Minerales y Recursos Naturales de Nuevo México en:

GR093ER Tyrone Peak Exploration Project - Regular Exploration Project (Part 4) -Mining and Minerals (nm.gov)

Nombre v dirección para enviar comentarios, objeciones o solic-itudes de Audiencia Pública por escrito:

Los comentarios escritos v/o solicitudes de audiencia públi-ca con respecto a la solicitud de permiso de exploración de berán enviarse a: Albert Chang, beran enviarse a: Albert Chang, director, División de Mineria y Minerales, 1220 South St. Francis Drive, Santa Fe, New México 87505 o por correo electrónico a: emnrd.mmd2@state nm.us. Dentro de los 30 días siguientes a la fecha de este aviso público, cualquier perso-na interesada podrá presentar comentarios por escrito sobre la solicitud ante el director en la di rección anterior y podrá solicitar una audiencia pública.

decedent. All persons having claims against the estate of the decedent are required to present their claims within four (4) months after the date of the first publication of any published notice to creditors or sixty (60) days after the date of mailing or other delivery of this notice. whichever is later, or the claims will be forever barred. Claims must be presented either to the undersigned personal representative at the address listed below, or filed with the Sixth Judicial District Court of Grant County, New Mexico, located at the following address: 201 N.

Cooper Street, 1st Floor, Silver City, New Mexico 88061. Dated: July 19, 2024.

BETSY M. HOLDSWORTH 102 Fast Fork Road Mimbres, New Mexico 88049

Prepared by ALAN D. GLUTH New Mexico Bar #14980 Gluth Law, LLC 2455 East Missouri, Suite C Las Cruces, New Mexico 88001 Telephone: (575) 556-8449

Facsimile: (575) 556-8446 Jy25,Ag1,8

Legal

QUORUM NOTICE

A potential quorum of the Grant County Board of Commissioners may be in attendance during the HMS Mimbres Valley Clinic, Grand Opening & Ribbon Cut-ting Event: on Thursday, Au-gust 1, 2024 beginning at 9am, 2672 Hwy 35, San Lorenzo, NM 88041. This is not a formal meeting of the Grant County Commission and no action will be taken. Chris M. Ponce,

Commission Chairman By: (s) Kristi Franco, **Executive Assistant**

Jv25.30

Legal

Pursuant to the New Mexi-co Mining Act Rules, 19.10.4 and 19.10.9.903A. through H. NMAC, Freeport-McMoRan Ty-rone Inc. (Tyrone) applied to the Mining and Minerals Division, New Mexico Energy, Minerals and Natural Resources Department (MMD) for an exploration permit adjacent to and north-east of the existing mining operation permitted under Tyrone Mine Permit GR010RE. Tyrone proposes to conduct exploration activities including construction of drill pads, access roads, and drilling to explore for copper minerals within a exploration permit area (referred to as Ty rone Peak) of approximately 900 acres. The actual disturbance associated with explora-tion is estimated to be approximately 40 acres for the current phase of exploration. Financial assurance to reclaim new disturbances related to exploration activities only is proposed.

Location of real property affect-

ed: The Tyrone Peak Exploration Project is located on private property adjacent to and north-east of the Tyrone Mine (approximately 10 miles south and 1 mile west of Silver City, Grant County, NM). The Tyrone Peak Exploration Project area is located within Sections 7, 17, and 18 of Township 19 South, Range 14 West and Sections 12-13 of Township 19 South, Range 15 West of the USGS 7.5' Tyrone, NM quadrangle map.

Permittee and mailing address: Freeport-McMoRan Tyrone Inc., Environmental Services Department, P.O. Box 571, Tyrone, New Mexico 88065.

A copy of the updated appli-

cation is available for viewing during normal business hours

New Mexico Energy, Minerals and Natural Resources Department Mining and Minerals Division 1220 South St. Francis Drive Santa Fe, New Mexico 87505

And also at: Freeport McMoRan Tyrone Inc. Environment Services Department Tyrone Mine Road, Highway 90

Tyrone, New Mexico 88065 This application can also be viewed or downloaded from the New Mexico Energy, Minerals and Natural Resources Depart-

GR093ER Tyrone Peak Exploration Project - Regular Exploration Project (Part 4) -Mining and Minerals (nm.gov)

nt website at:

Name and address to submit written comments or requests

for Public Hearing: Written comments and/or re quests for a public hearing with regard to the exploration permit application shall be submitted to: Albert Chang, Director, Min-ing and Minerals Division, 1220 South St. Francis Drive, Santa Fe, New Mexico 87505 or by email at: emnrd.mmd2@state. nm.us. Within 30 days of the date of this public notice, any interested person may file writ-ten comments regarding the application with the Director at the above address and may request a public hearing.

Legal

A Special Board Meeting of the Cobre Board of Education is scheduled for Monday, July 29, 2024, 5:00 pm at the Administra-tion Board Meeting Room, 900 Central Avenue, Bayard, NM or via YouTube Live Stream. https:// youtube.com/live/9Cv4haU VRGE?feature=share public viewing please call 1-314-474-3272 PIN: 4335018743 Public

streaming: All public questions or concerns, please email ccsd boardofedu@cobreschools.org. poardoreou we cobrescroots.org.
Please include name, mailing
address, and phone number in
order to respond by phone call
or letter. Agendas are available
at the Cobre Administration Office or may be viewed at www. cobreschools.org.

Jy25

Legal

STATE OF NEW MEXICO COUNTY OF GRANT SIXTH JUDICIAL DISTRICT COURT

IN THE MATTER OF THE ESTATE OF JANET GAIL TRAYNOR a/k/a JAN TRAYNOR, DECEASED

No. D-608-PB-2024-00013

NOTICE TO CREDITORS

NOTICE IS HEREBY GIVEN that Cathy Jefferson a/k/a Cathy Lynn Jefferson has been appointed Personal Representative of this estate. All persons having claims against this estate are required to present their claims within four (4) months after the date of the first publication of any published notice to creditors or sixty (60) days after the date of mailing or other delivery of this notice, whichever is later, or the claims will be forever barred. Claims must be presented either to the undersigned Personal Repre-sentative at their address as listed

below: CATHY JEFFERSON A/K/A CATHY LYNN JEFFERSON c/o The Streeter Law Firm, LLC 1100 S. MAIN STREET SUITE 100 LAS CRUCES, NEW MEXICO

88005

88005
You may also file claims with
the Clerk of the Sixth Judicial
District Court, of Grant County
located at the following address: 201 N. Cooper St. Silver City, NM 88061

Jv11.18.25

Legal

ADVERTISEMENT FOR BIDS (EJCDC C-111, 2018)
ADVERTISEMENT FOR BIDS

Catron County is requesting Bids for the construction of the following Project:

RE-BID CATRON COUNTY CROSBY ROAD ROADWAY AND DRAINAGE IMPROVEMENTS NMDOT LOCAL
GOVERNMENT ROAD FUND
STANTEC PROJECT # 181711312

Bids for the construction of the Project will be received by Deanna Duncan, Chief Procure-Deanna Duncan, Cnier Procure-ment Officer at the Catron Coun-ty Commission Office located at 100 Main Street, Second Floor, Reserve, New Mexico 87830 or VIA ZOOM MEETING:

VIA 200M MEETING: https://zoom.us/ j/91805581078?pwd=en h2ZG4sQ0bWdG216BSGtpt jamJARV.1 Meeting ID: 918 0558 1078 Passcode: 87830, until, August 12, 2024 at 3:00 p.m. local time. At that time the Bids received will be "mulbich" copened and read

be "publicly" opened and read. The Project includes, but is not limited to, the following Work: This project will consist of road-way and drainage channel construction, and drainage structure installation, on Crosby Road from its boundary with the US Forest Service and Terminating Southeast of Homestead Trail. The Project has an expected duration of (101) calendar days to substantial completion.

Obtaining the Bidding Documents

Information and Bidding Documents for the Project can be found at the following:

Stantec Consulting Service Inc. - Deanna Mascarenas, Project Coordinator

Phone - 505.349.8453; Email address: deanna.mas carenas@stantec.com

Electronic copies of Bidding Documents and plans may be re-Electronic copies of Bidding Doc-uments and plans may be re-quested from Stantec. Prospective Bidders are urged to register with Stantec as a plan holder, even if Bidding Documents are obtained from a plan room or source other than Stantec in either electronic or paper format. Stantec will update periodically with addenda, lists of registered plan holders, reports, and other information relevant to submitting a Bid for the Project. All official notifications, addenda, and official notifications, addenda, and other Bidding Documents will be offered only through Stantec. Neither Owner nor Engineer will be responsible for Bidding Documents, including addenda, if any, obtained from sources other than Stantec. Pre-bid Conference
NO PRE-BID MEETING.
Instructions to Bidders.

Instructions to Bidders.

For all further requirements re-garding bid submittal, qualifica-tions, procedures, and contract award, refer to the Instructions to Bidders that are included in

the Bidding Documents.

This Advertisement is issued by:
Owner: Catron County Deanna Duncan Chief Procurement

Officer Date: July 2024

Jy25

Legal Notice

Pursuant to the New Mexico Mining Act Rules, 19.10.4 and 19.10.9.903A. through H. NMAC, Freeport-McMoRan Tyrone Inc. (Tyrone) applied to the Mining and Minerals Division, New Mexico Energy, Minerals and Natural Resources Department (MMD) for an exploration permit adjacent to and northeast of the existing mining operation permitted under Tyrone Mine Permit GR010RE. Tyrone proposes to conduct exploration activities including construction of drill pads, access roads, and drilling to explore for copper minerals within a exploration permit area (referred to as Tyrone Peak) of approximately 900 acres. The actual disturbance associated with exploration is estimated to be approximately 40 acres for the current phase of exploration. Financial assurance to reclaim new disturbances related to exploration activities only is proposed.

<u>Location of real property affected</u>: The Tyrone Peak Exploration Project is located on private property adjacent to and northeast of the Tyrone Mine (approximately 10 miles south and 1 mile west of Silver City, Grant County, NM). The Tyrone Peak Exploration Project area is located within Sections 7, 17, and 18 of Township 19 South, Range 14 West and Sections 12-13 of Township 19 South, Range 15 West of the USGS 7.5' Tyrone, NM quadrangle map.

<u>Permittee and mailing address:</u> Freeport-McMoRan Tyrone Inc., Environmental Services Department, P.O. Box 571, Tyrone, New Mexico 88065.

A copy of the updated application is available for viewing during normal business hours at:

New Mexico Energy, Minerals and Natural Resources Department Mining and Minerals Division 1220 South St. Francis Drive Santa Fe, New Mexico 87505

And also at:
Freeport McMoRan Tyrone Inc.
Environment Services Department
Tyrone Mine Road, Highway 90
Tyrone, New Mexico 88065

This application can also be viewed or downloaded from the New Mexico Energy, Minerals and Natural Resources Department website at:

GR093ER Tyrone Peak Exploration Project - Regular Exploration Project (Part 4) - Mining and Minerals (nm.gov)

Name and address to submit written comments or requests for Public Hearing: Written comments and/or requests for a public hearing with regard to the exploration permit application shall be submitted to: Albert Chang, Director, Mining and Minerals Division, 1220 South St. Francis Drive, Santa Fe, New Mexico 87505 or by email at: emnrd.mmd2@state.nm.us. Within 30 days of the date of this public notice, any interested person may file written comments regarding the application with the Director at the above address and may request a public hearing.

Aviso Legal

En conformidad con las Reglas de la Ley de Minería de Nuevo México, 19.10.4 y 19.10.9.903A. a través de H. NMAC, la Compañía Freeport-McMoRan Tyrone Inc (Tyrone) solicitó a la División de Minería y Minerales, Departamento de Energía, Minerales y Recursos Naturales de Nuevo México (MMD, por sus siglas en inglés) un permiso de exploración adyacente y al noreste de la operación minera existente permitida bajo el Permiso de Mina de Tyrone GR010RE. Tyrone propone realizar actividades de exploración que incluyan la construcción de plataformas de perforación, caminos de acceso y perforación para explorar minerales de cobre dentro de un área de permiso de exploración (referida como Tyrone Peak) de aproximadamente 900 acres. Se estima que la perturbación real asociada con la exploración es de aproximadamente 40 acres para la fase actual de exploración. Se propone garantía financiera para recuperar nuevas perturbaciones relacionadas únicamente con actividades de exploración.

<u>Ubicación del inmueble afectado</u>: El Proyecto de Exploración Tyrone Peak está ubicado en una propiedad privada adyacente y al noreste de la Mina Tyrone (aproximadamente 10 millas al sur y 1 milla al oeste de Silver City, Condado de Grant, Nuevo México). El área del Proyecto de Exploración de Tyrone Peak está ubicada dentro de las Secciones 7, 17 y 18 del Municipio 19 Sur, Rango 14 Oeste y las Secciones 12-13 del Municipio 19 Sur, Rango 15 Oeste del mapa cuadrangular de Tyrone, NM de 7.5' del USGS.

<u>Titular del permiso y dirección postal</u>: Compañía Freeport-McMoRan Tyrone Inc., Departamento de Servicios Ambientales, P.O. Box 571, Tyrone, Nuevo México 88065.

Una copia de la solicitud actualizada está disponible para su visualización durante horas hábiles en:

Departamento de Energía, Minerales y Recursos Naturales de Nuevo México División de Minería y Minerales 1220 South St. Francis Drive Santa Fe, Nuevo México 87505

> Y también en: Compañía Freeport-McMoRan Tyrone Inc. Departamento de Servicios Ambientales Tyrone Mine Road, Highway 90 Tyrone, Nuevo México 88065

Esta solicitud también se puede ver o descargar del sitio web del Departamento de Energía, Minerales y Recursos Naturales de Nuevo México en:

GR093ER Tyrone Peak Exploration Project - Regular Exploration Project (Part 4) - Mining and Minerals (nm.gov)

Nombre y dirección para enviar comentarios, objeciones o solicitudes de Audiencia Pública por escrito:

Los comentarios escritos y/o solicitudes de audiencia pública con respecto a la solicitud de permiso de exploración deberán enviarse a: Albert Chang, director, División de Minería y Minerales, 1220 South St. Francis Drive, Santa Fe, New México 87505 o por correo electrónico a: emnrd.mmd2@state.nm.us. Dentro de los 30 días siguientes a la fecha de este aviso público, cualquier persona interesada podrá presentar comentarios por escrito sobre la solicitud ante el director en la dirección anterior y podrá solicitar una audiencia pública.



THE SILVER CITY INDEPENDENT PUBLISHING COMPANY, LLC

300 West Market Street • P.O. Box 1371 • Silver City, New Mexico 88062-1371 (575) 388-1576 • fax (575) 388-1196 • www.scdailypress.com

INVOICE FOR PUBLICATION OF LEGAL NOTICE

Freeport-McMoRan Tyrone Inc. Hwy 90 South, Tyrone Mine Rd. PO Box 571 Tyrone. NM 88065

Date:	Description:	PO#	Lines:	Price/Line:	Total:	
7/25/24	Exploration Permit (spn)		111	\$0.88	\$97.68	
				\$0.72	\$0.00	
				\$0.72	\$0.00	
				\$0.72	\$0.00	
				\$0.72	\$0.00	
				\$0.72	\$0.00	
				\$0.72	\$0.00	
	2					
Please incl	Please include copy of invoice with payment to ensure proper					
credit. Tax:					\$7.92	
				Grand Total:	\$105.60	

Affidavit of Publication

				ς	<
STATE	OF	NEW	MEXICO	_	~

COUNTY OF GRANT

Nickolas C. Seibel, being first duly sworn, on his oath says: That he is the publisher of the Silver City Daily Press and Independent, a newspaper published in the Town of Silver City, in the County of Grant and the State of New Mexico, and that said newspaper is now, and was at all times herein mentioned, a newspaper of general circulation.

That the advertisement, copy of which is hereto attached, was published in said hereinbefore mentioned newspaper once each and every week for 1 consecutive week(s), the first publication thereof having been made on 7/25/2024 and the last publication thereof having been made on 7/25/2024. That said newspaper was regularly printed, published and issued with said notice herein upon the following dates, to wit::

7/25/24	
Subscribed a	nd sworn to before me on this 13th day of 1000 FC Notary
MELANIE KAE	ROGERS

MELANIE KAE ROGERS
Notary Public - State of New Mexico
Commission # 1073686
My Comm. Expires Aug 2, 2026

Legal

Aviso Legal En conformidad con las Reglas de la Ley de Minería de Nuevo México, 19.10.4 y 19.10.9.903A. a través de H. NMAC, la Compañía Freeport-McMoRan Tyrone Inc (Tyrone) solicitó a la División de Minería y Minerales, Departamento de Energía, Minerales y Recursos Naturales de Nuevo México (MMD, por sus siglas en inglés) un permiso de exploración adyacen e ly al noreste de la operación minera existente permitida bajo el Permiso de Mina de Tyrone GR010RE. Tyrone propone realizar actividades de exploración que incluyan la construcción de plataformas de perforación, caminos de acceso y perforación para explorar minerales de cobre dentro de un área de permiso de exploración (referida como Tyrone Peak) de aproximadamente 900 acres.



THE SILVER CITY INDEPENDENT PUBLISHING COMPANY, LLC

300 West Market Street • P.O. Box 1371 • Silver City, New Mexico 88062-1371 (575) 388-1576 • fax (575) 388-1196 • www.scdailypress.com

INVOICE FOR PUBLICATION OF LEGAL NOTICE

Freeport-McMoRan Tyrone Inc. Hwy 90 South, Tyrone Mine Rd. PO Box 571 Tyrone. NM 88065

Date:	Description:	PO#	Lines:	Price/Line:	Total:
7/25/24	Exploration Permit (eng)	97	\$0.88	\$85.36
				\$0.72	\$0.00
				\$0.72	\$0.00
				\$0.72	\$0.00
				\$0.72	\$0.00
				\$0.72	\$0.00
				\$0.72	\$0.00
Please include copy of invoice with payment to ensure proper					\$85.36
credit.				Tax:	\$6.92
				Grand Total:	\$92.28

Affidavit of Publication

STATE OF NEW MEXICO _____ S S

COUNTY OF GRANT

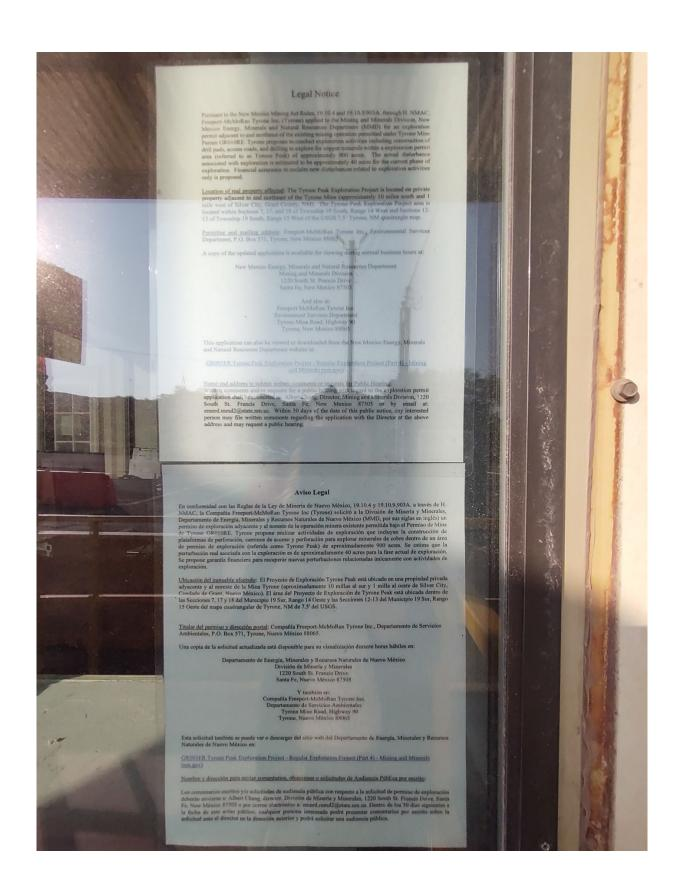
Nickolas C. Seibel, being first duly sworn, on his oath says: That he is the publisher of the Silver City Daily Press and Independent, a newspaper published in the Town of Silver City, in the County of Grant and the State of New Mexico, and that said newspaper is now, and was at all times herein mentioned, a newspaper of general circulation.

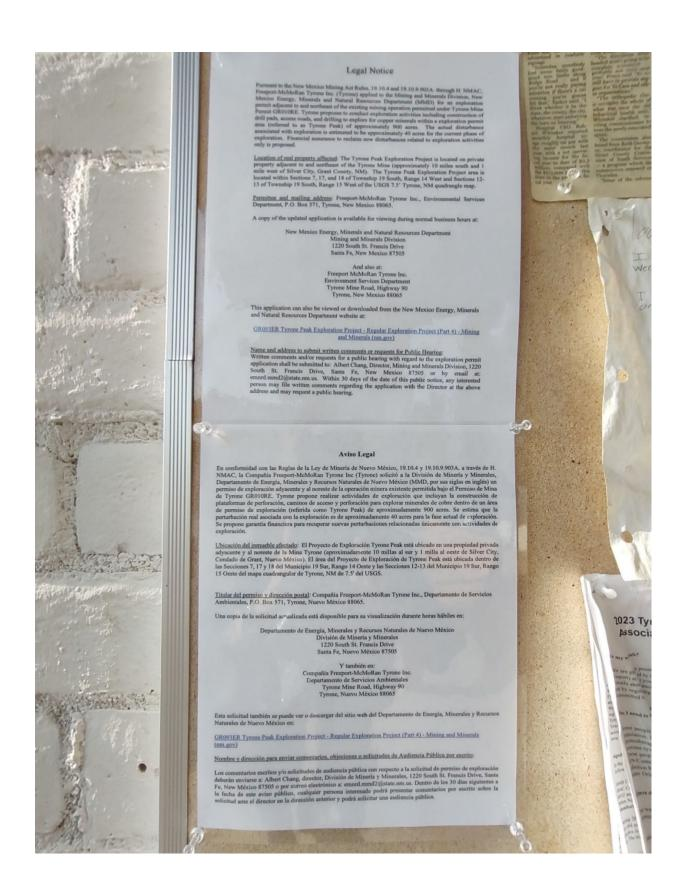
That the advertisement, copy of which is hereto attached, was published in said hereinbefore mentioned newspaper once each and every week for 1 consecutive week(s), the first publication thereof having been made on 7/25/2024 and the last publication thereof having been made on 7/25/2024. That said newspaper was regularly printed, published and issued with said notice herein upon the following dates, to wit::

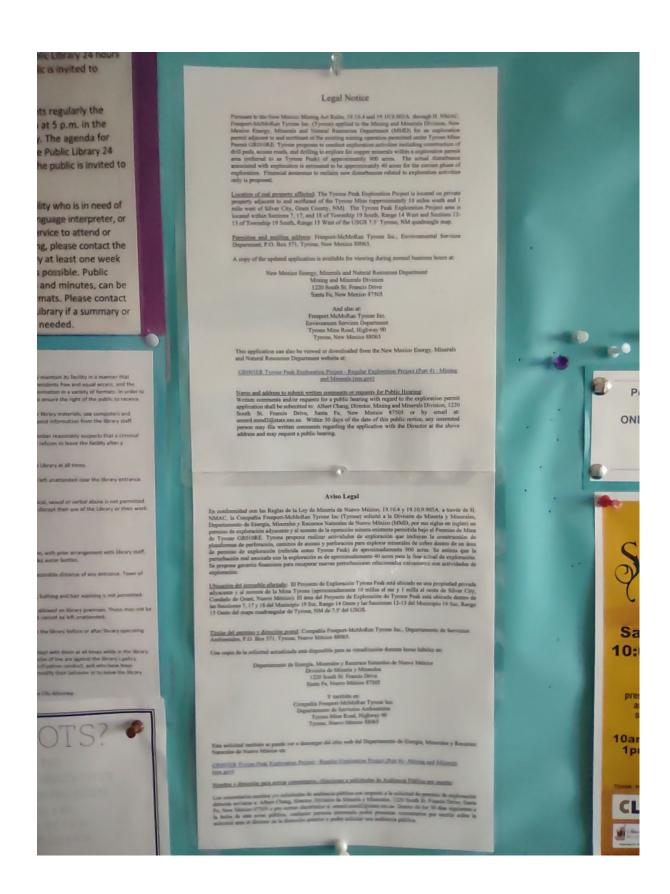
7/25/24	
Subscribed a	nd sworn to before me on this 13th day of County Rockelas C. Seibel day of County Rockelas C. Seibel Notary

MELANIE KAE ROGERS Notary Public - State of New Mexico Commission # 1073686 My Comm. Expires Aug 2, 2026 Legal

Pursuant to the New Mexico Mining Act Rules, 19.10.4 and 19.10.9.903A. through H. NMAC, Freeport-McMoRan Tyrone Inc. (Tyrone) applied to the Mining and Minerals Division, New Mexico Energy, Minerals and Natural Resources Department (MMD) for an exploration permit adjacent to and northeast of the existing mining operation permitted under Tyrorie Mine Permit GR010RE. Tyrone proposes to conduct exploration activities including construction of drill pads, access roads, and drilling to explore for copper minerals within a exploration permit area (referred to as Tyrone Peak) of approximately 900 acres. The actual disturbance associated with exploration is estimated to be approxi-









 $Public\ Notice\ Posted\ in\ English\ and\ Spanish\ at\ the\ Grant\ County\ Administration\ Building\ 7/25/24$



July 25, 2024

Via Certified Mail

Dear Neighbor:

Re: Permit No. GR093ER - Public Notice for Regular Exploration Permit (Part 4) Application for the Tyrone Peak Project at the Tyrone Mine

Freeport-McMoRan Tyrone Inc. (Tyrone) has applied to the New Mexico Energy, Minerals and Natural Resources Department, Mining and Minerals Division for a regular impact exploration permit under rules 19.10.4 and 19.10.9.903.A through H NMAC. This request proposes to conduct mineral exploration activities near the Tyrone Mine on private property. As

a nearby property owner, interested party or municipality, you are being provided the attached copy of the public notice concerning this application request.

If you have any questions, please feel free to contact the New Mexico Energy, Minerals and Natural Resources Department, Mining and Minerals Division in Santa Fe at (505) 490-0967 or Ms. Raechel Roberts at (575) 956-3290.

Sincerely,

Sherry Burt-Kested, Manager

Environmental Services



July 25, 2024

Via Certified Mail

To Whom It Concerns:

Re: Permit No. GR093ER - Public Notice for Regular Exploration Permit (Part 4) Application for the Tyrone Peak Project at the Tyrone Mine

Freeport-McMoRan Tyrone Inc. (Tyrone) has applied to the New Mexico Energy, Minerals and Natural Resources Department, Mining and Minerals Division for a regular impact exploration permit under rules 19.10.4 and 19.10.9.903.A through H NMAC. This request proposes to conduct mineral exploration activities near the Tyrone Mine on private property. As a nearby property owner, interested party or municipality, you are being provided the attached copy of the public notice concerning this application request.

If you have any questions, please feel free to contact the New Mexico Energy, Minerals and Natural Resources Department, Mining and Minerals Division in Santa Fe at (505) 490-0967 or Ms. Raechel Roberts at (575) 956-3290.

Sincerely,

Sherry Burt-Kested, Manager Environmental Services



July 25, 2024

Via Certified Mail #70203160000104768498

The Honorable Ken Ladner Mayor, Town of Silver City P.O. Box 1188 Silver City, NM 88062

Dear Mr. Ladner:

Re: Permit No. GR093ER - Public Notice for Regular Exploration Permit
(Part 4) Application for the Tyrone Peak Project at the Tyrone Mine

Freeport-McMoRan Tyrone Inc. (Tyrone) has applied to the New Mexico Energy, Minerals and Natural Resources Department, Mining and Minerals Division for a regular impact exploration permit under rules 19.10.4 and 19.10.9.903.A through H NMAC. This request proposes to conduct mineral exploration activities near the Tyrone Mine on private property. As a nearby property owner, interested party or municipality, you are being provided the attached copy of the public notice concerning this application request.

If you have any questions, please feel free to contact the New Mexico Energy, Minerals and Natural Resources Department, Mining and Minerals Division in Santa Fe at (505) 490-0967 or Ms. Raechel Roberts at (575) 956-3290.

Sincerely.

Sherry Burt-Kested, Manager Environmental Services



July 25, 2024

Via Certified Mail #70203160000104768504

Mr. Alex Brown Manager, Town of Silver City P.O. Box 1188 Silver City, NM 88062

Dear Mr. Brown:

Re: Permit No. GR093ER - Public Notice for Regular Exploration Permit (Part 4) Application for the Tyrone Peak Project at the Tyrone Mine

Freeport-McMoRan Tyrone Inc. (Tyrone) has applied to the New Mexico Energy, Minerals and Natural Resources Department, Mining and Minerals Division for a regular impact exploration permit under rules 19.10.4 and 19.10.9.903.A through H NMAC. This request proposes to conduct mineral exploration activities near the Tyrone Mine on private property. As a nearby property owner, interested party or municipality, you are being provided the attached copy of the public notice concerning this application request.

If you have any questions, please feel free to contact the New Mexico Energy, Minerals and Natural Resources Department, Mining and Minerals Division in Santa Fe at (505) 490-0967 or Ms. Raechel Roberts at (575) 956-3290.

Sincerely.

Sherry Burt-Kested, Manager Environmental Services



July 25, 2024

Via Certified Mail #70203160000104768511

Ms. Charlene Webb Manager, County of Grant P.O. Box 898 Silver City, NM 88062

Dear Ms. Webb:

Re: Permit No. GR093ER - Public Notice for Regular Exploration Permit (Part 4) Application for the Tyrone Peak Project at the Tyrone Mine

Freeport-McMoRan Tyrone Inc. (Tyrone) has applied to the New Mexico Energy, Minerals and Natural Resources Department, Mining and Minerals Division for a regular impact exploration permit under rules 19.10.4 and 19.10.9.903.A through H NMAC. This request proposes to conduct mineral exploration activities near the Tyrone Mine on private property. As a nearby property owner, interested party or municipality, you are being provided the attached copy of the public notice concerning this application request.

If you have any questions, please feel free to contact the New Mexico Energy, Minerals and Natural Resources Department, Mining and Minerals Division in Santa Fe at (505) 490-0967 or Ms. Raechel Roberts at (575) 956-3290.

Sincerely,

Sherry Burt-Kested, Manager Environmental Services



July 25, 2024

Via Certified Mail #70203160000104768528

Mr. Chris Ponce Grant County Commissioner District 1 P.O. Box 898 Silver City, NM 88062

Dear Mr. Ponce:

Re: Permit No. GR093ER - Public Notice for Regular Exploration Permit (Part 4) Application for the Tyrone Peak Project at the Tyrone Mine

Freeport-McMoRan Tyrone Inc. (Tyrone) has applied to the New Mexico Energy, Minerals and Natural Resources Department, Mining and Minerals Division for a regular impact exploration permit under rules 19.10.4 and 19.10.9.903.A through H NMAC. This request proposes to conduct mineral exploration activities near the Tyrone Mine on private property. As a nearby property owner, interested party or municipality, you are being provided the attached copy of the public notice concerning this application request.

If you have any questions, please feel free to contact the New Mexico Energy, Minerals and Natural Resources Department, Mining and Minerals Division in Santa Fe at (505) 490-0967 or Ms. Raechel Roberts at (575) 956-3290.

Sincerely.

Sherry Burt-Kested, Manager Environmental Services



July 25, 2024

Via Certified Mail #70203160000104768535

Mr. Eloy H. Medina Grant County Commissioner District 2 P.O. Box 898 Silver City, NM 88062

Dear Mr. Medina:

Re: Permit No. GR093ER - Public Notice for Regular Exploration Permit (Part 4) Application for the Tyrone Peak Project at the Tyrone Mine

Freeport-McMoRan Tyrone Inc. (Tyrone) has applied to the New Mexico Energy, Minerals and Natural Resources Department, Mining and Minerals Division for a regular impact exploration permit under rules 19.10.4 and 19.10.9.903.A through H NMAC. This request proposes to conduct mineral exploration activities near the Tyrone Mine on private property. As a nearby property owner, interested party or municipality, you are being provided the attached copy of the public notice concerning this application request.

If you have any questions, please feel free to contact the New Mexico Energy, Minerals and Natural Resources Department, Mining and Minerals Division in Santa Fe at (505) 490-0967 or Ms. Raechel Roberts at (575) 956-3290.

Sincerely,

Sherry Burt-Kested, Manager Environmental Services



July 25, 2024

Via Certified Mail #70203160000104768542

Ms. Alicia Edwards Grant County Commissioner District 3 P.O. Box 898 Silver City, NM 88062

Dear Ms. Edwards:

Re: Permit No. GR093ER - Public Notice for Regular Exploration Permit (Part 4) Application for the Tyrone Peak Project at the Tyrone Mine

Freeport-McMoRan Tyrone Inc. (Tyrone) has applied to the New Mexico Energy, Minerals and Natural Resources Department, Mining and Minerals Division for a regular impact exploration permit under rules 19.10.4 and 19.10.9.903.A through H NMAC. This request proposes to conduct mineral exploration activities near the Tyrone Mine on private property. As a nearby property owner, interested party or municipality, you are being provided the attached copy of the public notice concerning this application request.

If you have any questions, please feel free to contact the New Mexico Energy, Minerals and Natural Resources Department, Mining and Minerals Division in Santa Fe at (505) 490-0967 or Ms. Raechel Roberts at (575) 956-3290.

Sincerely,

Sherry Burt-Kested, Manager Environmental Services



July 25, 2024

Via Certified Mail #70203160000104768559

Ms. Guadalupe Cano Silver City District 4 Councilor P.O. Box 1188 Silver City, NM 88062

Dear Ms. Cano:

Re: Permit No. GR093ER - Public Notice for Regular Exploration Permit

(Part 4) Application for the Tyrone Peak Project at the Tyrone Mine

Freeport-McMoRan Tyrone Inc. (Tyrone) has applied to the New Mexico Energy, Minerals and Natural Resources Department, Mining and Minerals Division for a regular impact exploration permit under rules 19.10.4 and 19.10.9.903.A through H NMAC. This request proposes to conduct mineral exploration activities near the Tyrone Mine on private property. As a nearby property owner, interested party or municipality, you are being provided the attached copy of the public notice concerning this application request.

If you have any questions, please feel free to contact the New Mexico Energy, Minerals and Natural Resources Department, Mining and Minerals Division in Santa Fe at (505) 490-0967 or Ms. Raechel Roberts at (575) 956-3290.

Sincerely,

Sherry Burt-Kested, Manager

Environmental Services

Mailing List Surrounding Property Owner (½ mile)

Cordova Associates 1039 E. Badillo St. Covina, CA 91724

Mailing List Municipalities

The Honorable Ken Ladner Mayor, Town of Silver City P.O. Box 1188 Silver City, NM 88062

Mr. Alex Brown Manager, Town of Silver City P.O. Box 1188 Silver City, NM 88062

Ms. Charlene Webb Manager, County of Grant P.O. Box 898 Silver City, NM 88062

Mr. Chris Ponce Grant County Commissioner District 1 P.O. Box 898 Silver City, NM 88062

Mr. Eloy H. Medina Grant County Commissioner District 2 P.O. Box 898 Silver City, NM 88062

Ms. Alicia Edwards Grant County Commissioner District 3 P.O. Box 898 Silver City, NM 88062

Ms. Guadalupe Cano Silver City District 4 Councilor P.O. Box 1188 Silver City, NM 88062

	FIRST NAME		TITLE	COMPANY	ADDRESS	CITY, ST & ZIP
		Trujillo	Cabinet Secretary	Indian Affairs Department	1220 S. St. Francis Drive	Santa Fe, NM 87505-0115
		Rehberg	Mining Law Program Lead	Bureau of Land Management	301 Dinosaur Trail	Santa Fe, NM 87508
	John	Cornell	Campaign Coordinator	New Mexico Wildlife Federation	6100 Seagull St. N.E. #105	Albuquerque, NM 87109
Ms.		McCarthy	State Forester	State Forestry Division, EMNRD	1220 S. St. Francis Drive	Santa Fe, NM 87505
			General Manager	Freeport-McMoRan Tyrone Operations	P.O. Box 571	Tyrone, NM 88065
Dr.			Archeologist	Department of Cultural Affairs/Historic Preservation	407 Galisteo Street, Suite 236	Santa Fe, NM 87501
	Chris	Heffner	State Mine Inspector	Bureau of Mine Safety	801 Leroy Place	Socorro, NM 87801
	Elizabeth	German	Attorney at Law	German Burnette & Associates	11728 Linn Ave, NE	Albuquerque, NM 87123
		Zemlick	Hydrology Bureau Chief	Office of the State Engineer	P.O. Box 25102	Santa Fe, NM 87504-5102
	Jenna	Padilla	Forest Geologist	U.S.D.A. Forest Service	2113 Osuna Road NE	Albuquerque, NM 87113
	Joel	Lusk	Biologist	U.S. Department of Interior U.S. Fish and Wildlife	2105 Osuna NE	Albuquerque, NM 87113
	AND DESCRIPTION OF THE PARTY OF	Meech	President	C&E Concrete	P.O. Box 2547	Milan, NM 87021
		Jantz	Senior Staff Attorney	NM Environmental Law Center	1405 Luisa St., Ste. 5	Santa Fe, NM 87505-0115
		Fox	Program Manager	New Mexico Environment Department	P.O. Box 5469	Santa Fe, NM 87502
		Newcomer	Associate Director	New Mexico Wilderness Alliance	P.O. Box 25464	Albuquerque, NM 87125
		Garcia	Commissioner	New Mexico State Land Office	P.O. Box 1148	Santa Fe, NM 87504
		Victor	Minerals Leasing Manager	New Mexico State Land Office	P.O. Box 1148	Santa Fe, NM 87504
	Paul	Robinson	Research Director	Southwest Research and Information Ctr.	P.O. Box 4524	Albuquerque, NM 87196
		Zupan	Executive Director	Amigos Bravos	P.O. Box 238	Taos, NM 87571
		Siwik	Executive Director	Gila Resources Information Project	305A N. Cooper	Silver City, NM 88061
		Gulde	Manager, Environmental Affairs	Chevron Mining Company	P.O. Box 469	Questa, NM 87556
-		Wunder	Chief, Conservation Svcs. Div.	New Mexico Department of Game and Fish	P.O. Box 25112	Santa Fe, NM 87504
		Ingram	Attorney at Law	Cavin & Ingram, P.A.	40 First Plaza, Suite 610	Albuquerque, NM 87102
Mr.		Macias	Property Owner in Fierro, NM	N/A (for FMI Mines)	5270 Plumstead Dr.	Colorado Springs, CO 80920
Ms.	Anne	George	Property Owner in Oak Grove	N/A (for Tyrone & Little Rock Mines)	36 H Bar M Drive	Silver City, NM 88061
Ms.	Jill	Winans		N/A (for Tyrone/Little Rock Mines)	10 X Bar X	Silver City, NM 88061
Ms.	Jodie	Knight		N/A (for Tyrone/Little Rock Mines)	PO Box 658	Silver City, NM 88062
Mr.	Gregg	Jarrette		N/A (for Tyrone/Little Rock Mines)	PO Box 1394	Silver City, NM 88062
Ms.	Deborah	Jarrette		N/A (for Tyrone/Little Rock Mines)	PO Box 1394	Silver City, NM 88062
Ms.	Christine	Hess		N/A (for Tyrone/Little Rock Mines)	91 Armijo Rd.	Silver City, NM 88061
Ms.	Sally	Paez	Staff Attorney	New Mexico Wilderness Alliance	P.O. Box 25464	Albuquerque, NM 87125







U.S. Postal Service™ CERTIFIED MAIL® RECEIPT 517 Domestic Mail Only For delivery information, visit our website at www.usps.com® Silver City: NM 88062 72 Certified Mail Fee \$4.85 0871 5 . \$0.00 Extra Services & Fees (check box, add fe eggppppppp Return Receipt (hardcopy) \$0.00 Return Receipt (electronic) Postmark \$0.00 Certified Mail Restricted Delivery Here Adult Signature Required \$0.00 Adult Signature Restricted Delivery \$ 20240725-100 P₀ \$0.73 376 07/25/2024 Total Postage a 7020 Sent To Ms. Charlene Webb Manager, County of Grant Street and Apt. P.O. Box 898 City, State, ZIP-Silver City, NM 88062 PS Form 3800

















